

Flood Hazard Mapping and Monitoring of Flood plains around AUDA Areas



Name: MAITRI NAYANKUMAR BHATT

Designation: Student Institution: GIDM

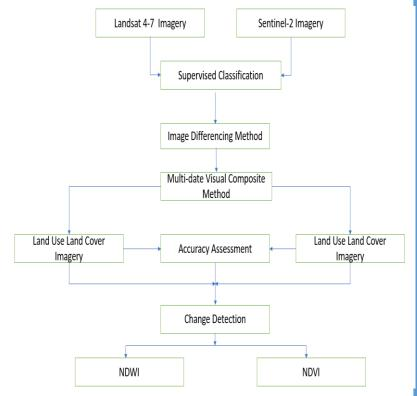
Guide: Kamini Rathod

Contact e-mail: eaapm-gidm@gujarat.gov.in

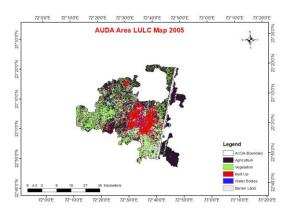
- MAJOR OBJECTIVES: Flood Hazard Mapping
- > Monitoring of flood plains in AUDA areas
- > Interpretation and Possible Recommendations


1 DEC 2023 20 April 2024

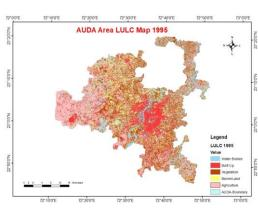
METHODOLOGY FLOW CHART:



RESULTS/MAJOR FINDINGS:







CONCLUSION: After observing the results and outputs of each study area, the following conclusions have been drawn 1995 2005 and 2023 LULC maps Shown Here.